Appendix B Environmental Protection (Darling Range Bauxite Mining Proposals) Exemption Order 2023

Alcoa Monthly Report
Clause 10






Monthly Reporting Dashboard – Page 1

Section 10 Monitoring Potential Drainage Incidents

¹Refers only to monitors located in areas covered by the Exemption Order.

Section 2 – Clause 10 2(c) (i) Production and Exploration Summary

Production (HUN and WDL)	Month (Dec-24)	YTD (CY)	Limit	Status
Production Tonnes Huntly	1.4	19.8		•
Production Tonnes Willowdale	1.0	10.5		•
Total Bauxite Production Tonnes	2.4	30.3	38 MT	•
Exploration	Month (Dec-24)	YTD (CY)	Limit	Status
Total Exploration Holes	3,648	61,009	105,000	•



Section 3 Clause 10 2(c) (i) and Clause 10 2(c) (iii) Activities Summary and Forecast

	December 2024		January 2025			February 2025		5	
Area	*Cleared	Stabilised	Seeded	*Clearing	Stabilised	Seeded	*Clearing	Stabilised	Seeded
Huntly									
Total HUN Mine Disturbance Footprint (ha)	29.16	18.38	23.71	14	22	43	17	8	41
Total WDL mine disturbance footprint (ha)	0	6.44	0	0	0	10.9	0	0	39.3

Definitions

- Cleared disturbance to native vegetation and other flora
- Stabilised

 In relation to an area that has been disturbed, means carry out landscaping, ripping and other appropriate operations to prevent erosion of sediment, promote infiltration and manage surface water runoff
- Seeded landform established and seeding complete

² Potential Events - Currently being investigated in accordance with section 6(2) of the Exemption Order to determine whether any of the events were mining related.

^{*} Clearing only considers completed hectares



Monthly Reporting Dashboard – Page 2

Section 4 – Clause 2(c) (ii)
Activities Ceased during the Period for Huntly

Maps for Huntly

Avos	December 2024					
Area	Haul Roads ^(a)	Infrastructure ^(b)	Mining			
Within 1km Reservoir (ha)	0	0	0			
Serpentine Pipehead Dam Catchment (ha)	0	0	0			
Within RPZ and >16% average slope (ha)	0	0	0			
Within 10m of BC nesting/significant trees (ha)	0	0	0			

Definitions

- (a) Haul roads includes road infrastructure
- **(b)** Infrastructure Includes drainage control, mining and monitoring infrastructure

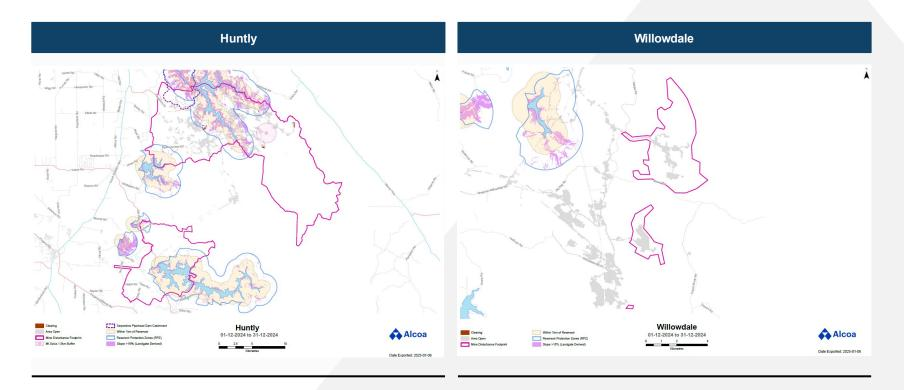
No cessation activities to report this month

Maps for Willowdale

Cessation of mining activities in the above-mentioned areas is not applicable to the Willowdale mine

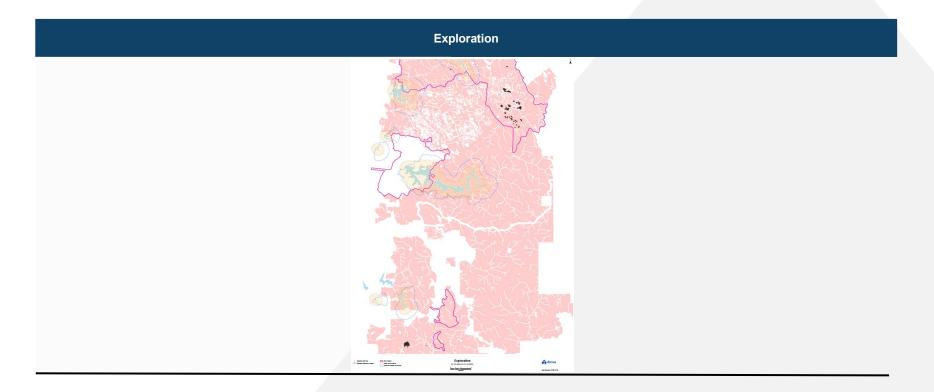


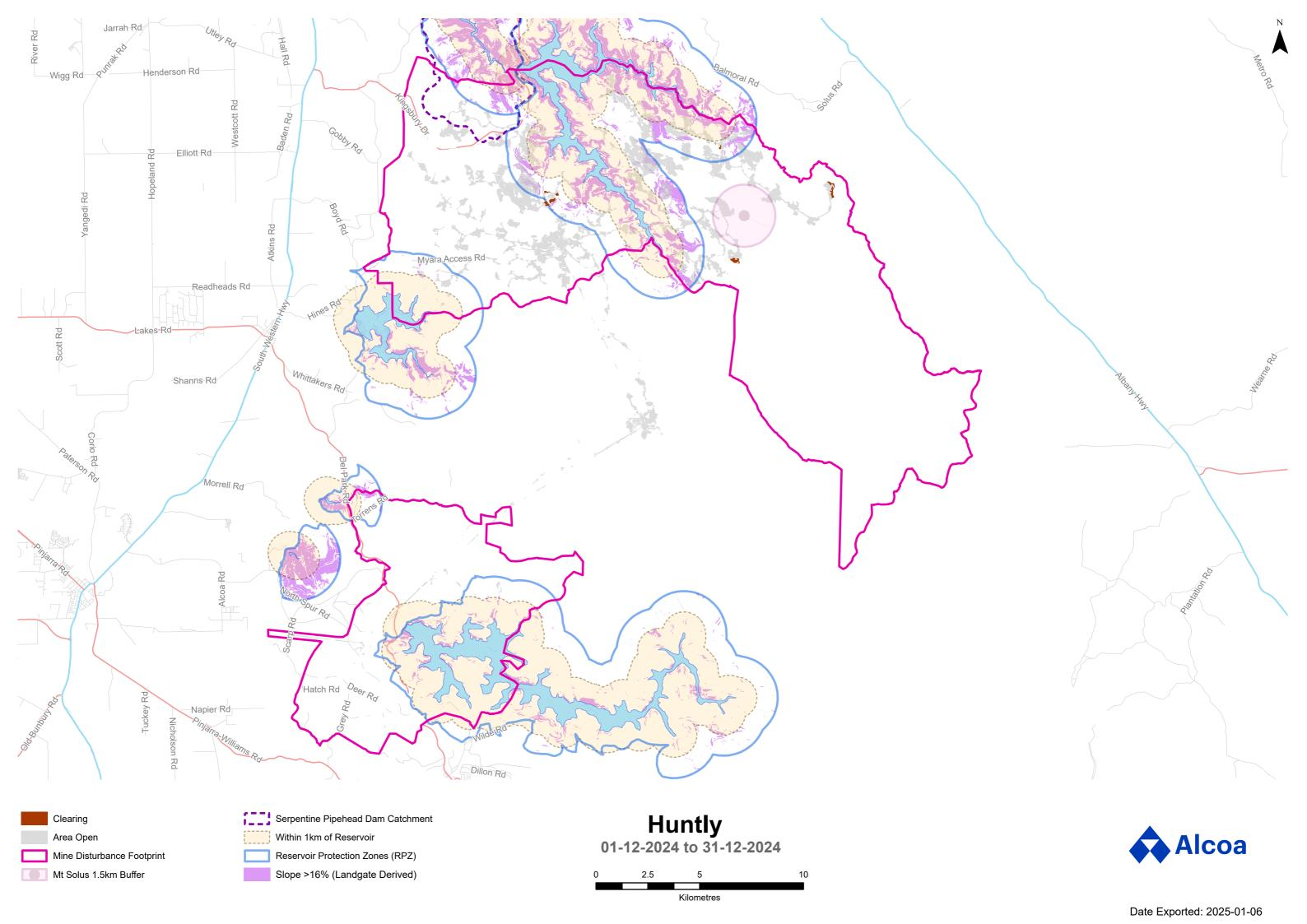
Appendix A – Monitoring Results

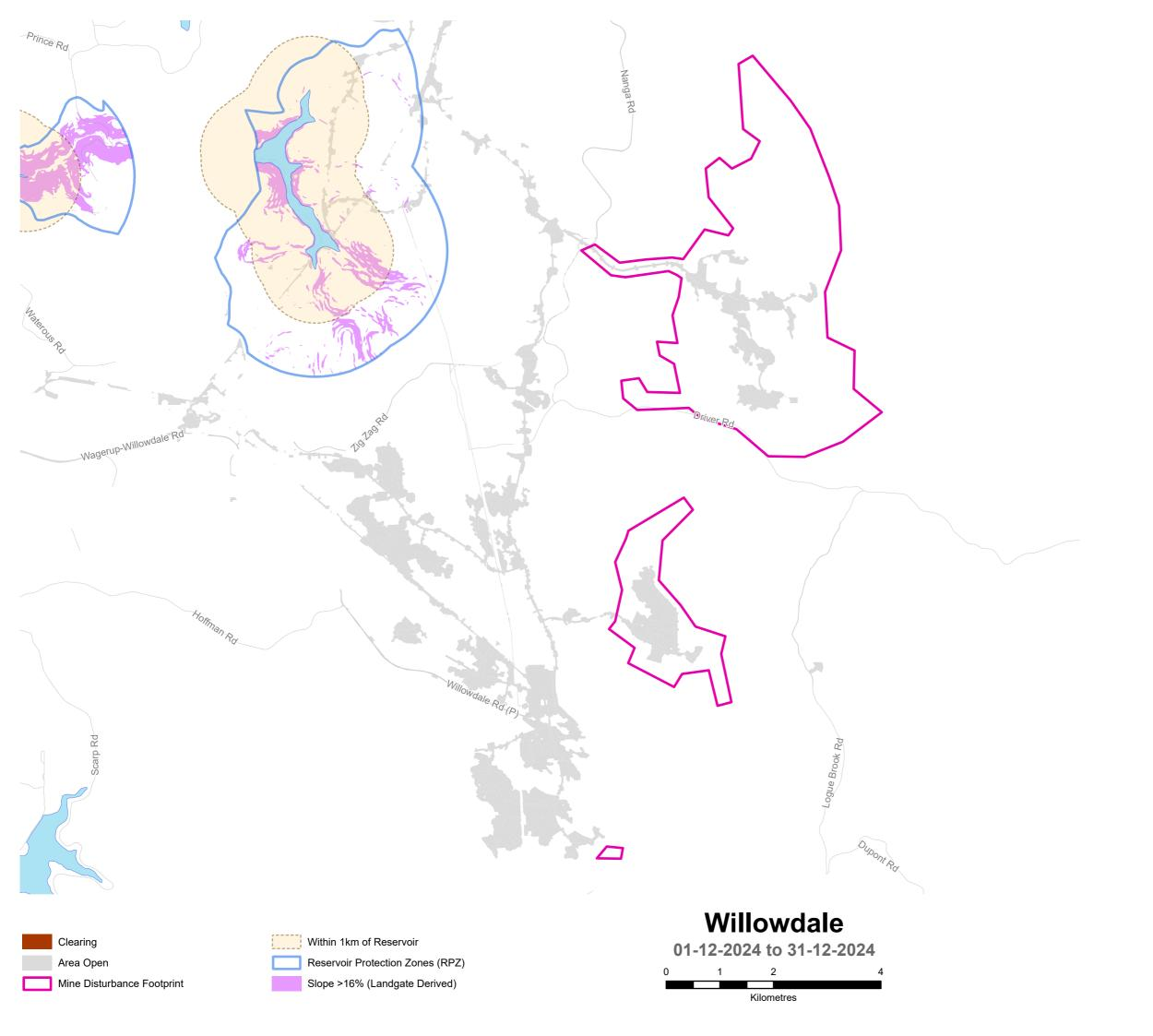




Appendix A – Monitoring Results









Date Exported: 2025-01-06

